



State Land Service Republic of Latvia

ROLE OF CADASTRE IN THE REAL ESTATE MASS VALUATION PROCESS

Vents Priedoliņš Cadastre Development Manager



Riga, 2023

630 EMPLOYEES ALL OVER THE COUNTRY

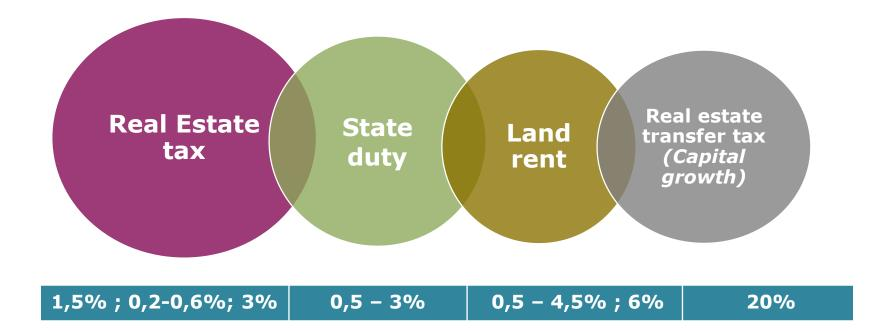
Capital: **Riga** Area: **64 589 km²** Population: **1,88 million** Local municipalities: **43** State cities: **10** Coastline: **498 km**



REAL ESTATE REGISTRATION AND TAXATION SYSTEM IN LATVIA



REAL ESTATE TAXES IN LATVIA



Usage of cadastral value is increasing because of its objectivity, and full coverage of objects in Latvia

REAL ESTATE TAX RATES

FOR LAND



1.5%

+1.5% for uncultivated agricultural land or land with dilapidated buildings

FOR BUILDINGS



COMMERCIAL BUILDINGS 1.5%



RESIDENTAL BUILDINGS

0.2 - 0.6%

(depending on the cadastral value)

Additional tax **up to 3%** if the building is dilapidated

REAL ESTATE TRANSFER TAX RATES

Applied during the registration of proprietary rights:



0,5% for relatives



1,5% for private individuals



2% for legal entities



The Real Estate Transfer Tax is calculated from either cadastral value or transaction amount (largest one)

Cadastral values are **calculated** automatically for all real estate registered in the Cadastre by applying calculation models approved by the government

Cadastral values are **re-calculated** if the base of values or real estate data (factors included in the valuation formulas) changes

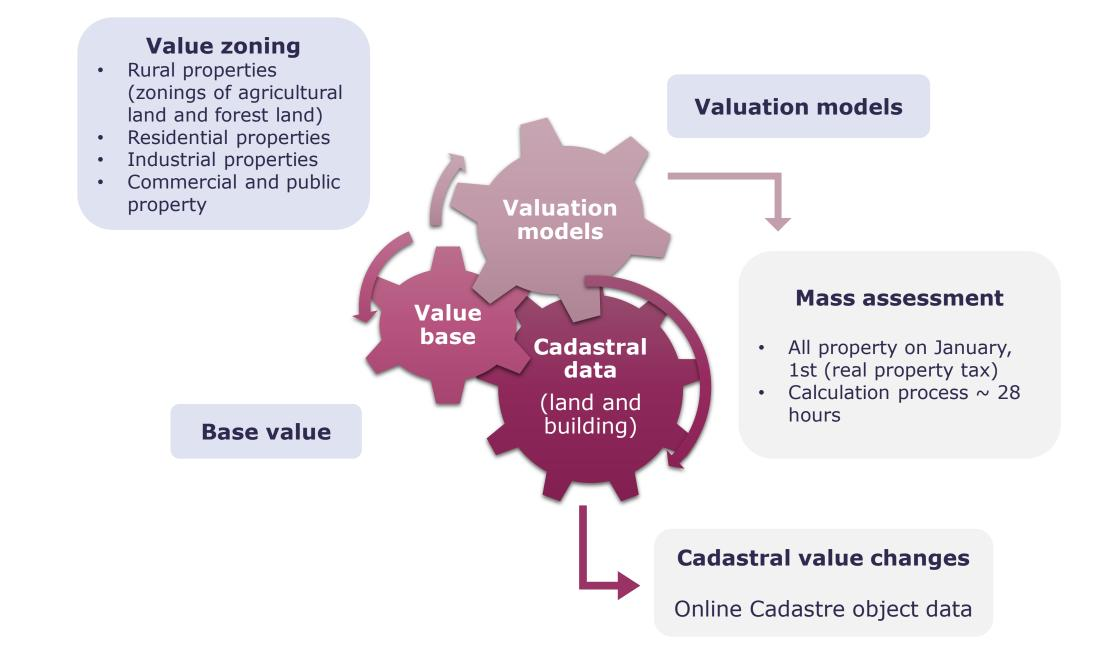


Every year values for each real estate object are calculated automatically

JUN 15

Cadastral value prognosis for next year is calculated for municipalities who can plan the tax revenue accordingly

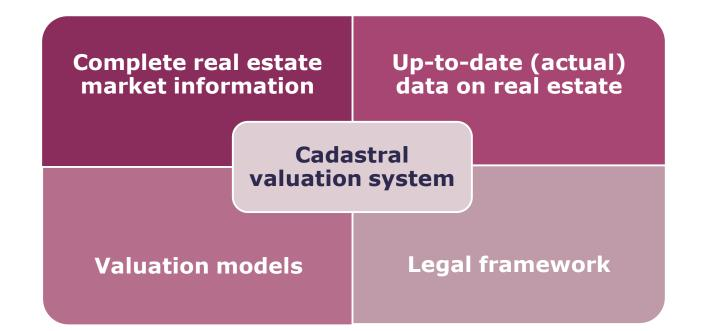




PRINCIPLES OF CADASTRAL VALUATION

Cadastral valuation

mass valuation process that uses standardised models and valuation methods to value real estate on the basis of real estate market information



REAL ESTATE MASS VALUATION IN LATVIA



IMPLEMENTATION

The State Land Service of Latvia

	ļ
	/

BASIC PRINCIPLES OF CADASTRAL VALUATION

Set in the National Cadastre Law (<u>here</u>, ENG)



VALUATION PROCESS

In accordance with the Regulations, set by the Cabinet of Ministers and approved by the government



CADASTRAL VALUATION PROCESS

DEVELOPMENT OF A CADASTRAL VALUE BASE

- Accumulates information on real estate market transactions and other factors affecting the cadastral value
- Applies internationally recognised valuation techniques
- Develops value zonings, establishes baselines (base values, reference areas, correction factors)
- Performs valuation quality assessment
- Develops/alters valuation models

CALCULATION OF CADASTRAL VALUES

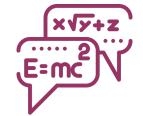
Cadastral values are calculated automatically using the data registered in the Cadastre, without surveying the property in the field



CADASTRAL VALUATION PROCESS



Cadastral values calculated automatically



Formulas approved by the government



Data used from the Cadastre

Valuation models

- building land;
- rural land;
- individual residential housing;
- multifunctional buildings;
- other non residential buildings.

Development of cadastral valuation base

- value zoning;
- value base indicators (base values, standard area, correction coefficients).

DATA FROM CADASTRE USED IN THE CALCULATION OF CADASTRAL VALUES



DEVELOPMENT OF VALUE ZONING

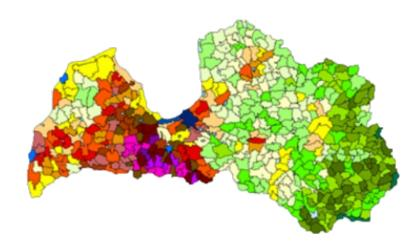
VALUE ZONING

Division of the state territory into territories where the value of mutually comparable real estate in the real estate market is relatively similar.



FOR RURAL LAND VALUATION

- Agricultural zoning
- Zoning of forest land





FOR BUILDINGS AND BUILDING LAND VALUATION

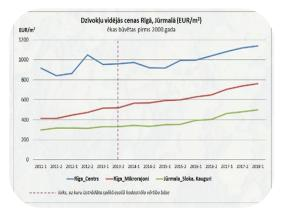
Building zoning



Most important factor influencing the value: Location of the object

PUBLICATION OF THE CADASTRAL VALUE BASE

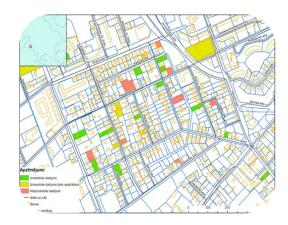
kadastrs.lv vzd.gov.lv



Real estate price trends



Ratio analysis (with current and projected cadastral values) - in the country, by municipalities, by property groups

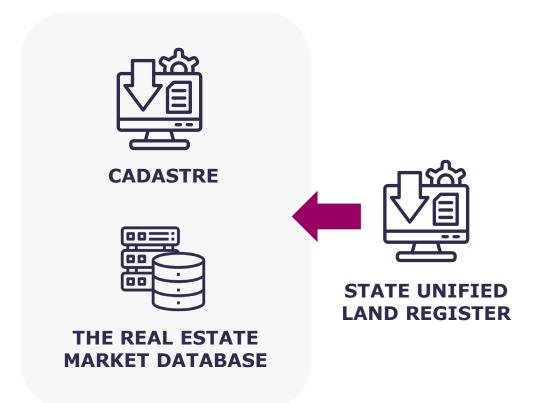


Real estate market transaction information

	Zonas numurs, nosaukums	3-0090000-001
	Zonas numurs, nosaukums Pašvaldība	3-0090000-001 Jelgava
nženiertehnisko	Pašvaldība	Jelgava
nženiertehnisko	Pašvaldība Ūdensapgāde	Jelgava Daļai teritorijas nodrošināts
nženiertehnisko	Pašvaldība Odensapgāde Kanalizācija	jelgava Daļai teritorijas nodrošināts Daļai teritorijas nodrošināts
nženiertehnisko komunikāciju tikli	Pašvaldība Ūdensapgāde Kanalizācija Gāzes apgāde (LPG, LG)	Jelgava Daļai teritorijas nodrošināts Daļai teritorijas nodrošināts Daļai teritorijas nodrošināts
Centralizētie inženiertehnisko komunikāciju tikli zīdes infrastruktūra	Pašvaldība Ūdensapgāde Kanalizācija Gāzes apgāde (LPG, LG) Siltumapgāde	Jelgava Daļai teritorijas nodrošināts Daļai teritorijas nodrošināts Daļai teritorijas nodrošināts Daļai teritorijas nodrošināts

Value zone describing information (provision of technical, environmental and social infrastructure, etc.)

THE REAL ESTATE MARKET DATABASE PURPOSE: DEVELOPMENT OF THE CADASTRAL VALUE BASE



The data from the Real Estate Market Database is open for the public since 2022 and available on the Latvian Open Data Portal <u>here</u>

WHAT TYPE OF DATA IS STORED IN THE REAL ESTATE DATABASE?



Data describing the market transactions

- time,
- price,
- place




- area,
- use,
- land cover

Data describing the buildings

- area,
- type of use,
- depreciation



- size,
- number of premises,
- floor



THE IMPORTANCE OF CADASTRAL DATA FOR VARIOUS IMPORTANT DECISIONS IS NOT FULLY RECOGNIZED YET.

WE HAVE THE OPPORTUNITY TO CHANGE THIS AND WE ARE WORKING TOWARDS IT!



FOLLOW US **FOLLOW US**

www.vzd.gov.lv www.kadastrs.lv



State Land Service Republic of Latvia

ANY QUESTIONS?